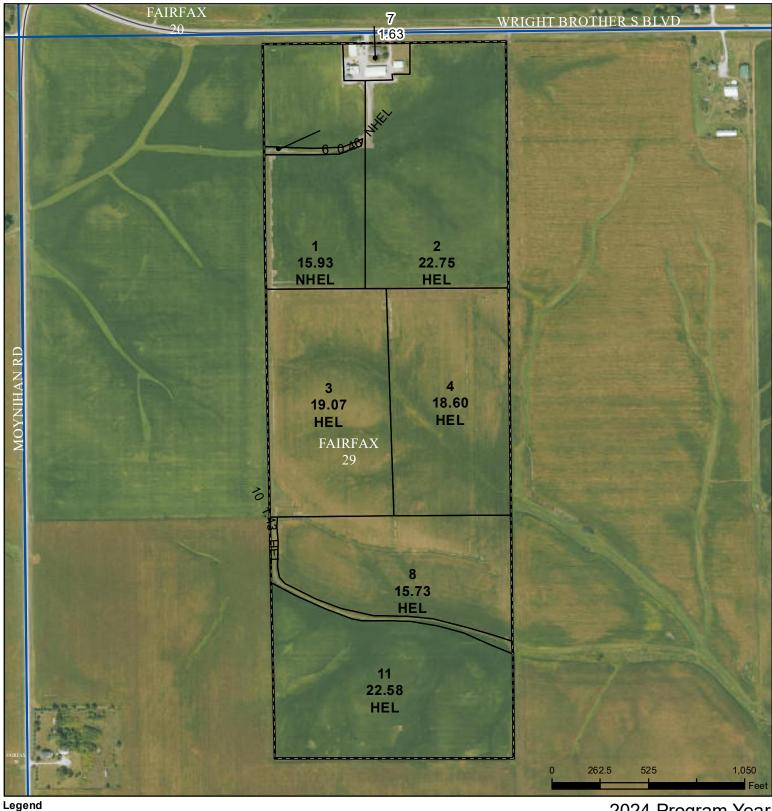
## Linn County, Iowa





Cropland Tract Boundary —

Wetland Determination Identifiers

CRP

lowa PLSS

lowa Roads

Restricted Use

Non-Cropland

Exempt from Conservation

Tract Cropland Total: 116.55 acres

2024 Program Year
Map Created May 01, 2024

Farm **7602** Tract **653** 

Compliance Provisions
United States Department of Agriculture (USDA) Farm Service Agency (FSA) maps are for FSA Program administration only. This map does not represent a legal survey or reflect actual ownership; rather it depicts the information provided directly from the producer and/or National Agricultural Imagery Program (NAIP) imagery. The producer accepts the data 'as is' and assumes all risks associated with its use. USDA-FSA assumes no responsibility for actual or consequential damage incurred as a result of any user's reliance on this data outside FSA Programs. Wetland identifiers do not represent the size, shape, or specific determination of the area. Refer to your original determination (CPA-026 and attached maps) for exact boundaries and determinations or contact USDA Natural Resources Conservation Service (NRCS).

IOWA LINN

United States Department of Agriculture Farm Service Agency

Abbreviated 156 Farm Record

FARM: 7602

Prepared: 6/20/24 2:05 PM CST

Crop Year: 2024

Form: FSA-156EZ

See Page 2 for non-discriminatory Statements.

Operator Name : ROBERT W KOUTNY ESTATE

CRP Contract Number(s) : None

**Recon ID** : 19-113-2020-30

Transferred From : None
ARCPLC G/I/F Eligibility : Eligible

	Farm Land Data											
Farmland	Cropland	DCP Cropland	WBP	EWP	WRP	GRP	Sugarcane	Farm Status	Number Of Tracts			
118.18	116.55	116.55	0.00	0.00	0.00 0.00		0.0	Active	1			
State Conservation	Other Conservation	Effective DCP Cropland		Double Cropped		CRP	MPL	DCP Ag.Rel. Activity	SOD			
0.00	0.00	116.5	5	0.00		0.00	0.00	0.00	0.00			

Crop Election Choice										
ARC Individual	ARC County	Price Loss Coverage								
None	CORN, SOYBN	None								

DCP Crop Data											
Crop Name Base Acres		CCC-505 CRP Reduction Acres	PLC Yield	HIP							
Corn	65.60	0.00	145								
Soybeans	44.80	0.00	46								

TOTAL 110.40 0.00

## **NOTES**

Tract Number : 653

Description: fairfax 29FSA Physical Location: IOWA/LINNANSI Physical Location: IOWA/LINN

BIA Unit Range Number :

HEL Status : HEL field on tract. Conservation system being actively applied

Wetland Status : Wetland determinations not complete

WL Violations : None

Owners : ROBERT W KOUTNY ESTATE

Other Producers : None Recon ID : None

Tract Land Data											
Farm Land	d Cropland DCP Cropland		WBP EWP		WRP	GRP	Sugarcane				
118.18	116.55	116.55	0.00	0.00	0.00	0.00	0.0				

IOWA LINN

United States Department of Agriculture Farm Service Agency

Abbreviated 156 Farm Record

FARM: 7602

Prepared: 6/20/24 2:05 PM CST

Crop Year: 2024

## Tract 653 Continued ...

Form: FSA-156EZ

State Conservation	On Conservation Effective DCP		Double Cropped	CRP	MPL	DCP Ag. Rel Activity	SOD
0.00	0.00	116.55	0.00	0.00	0.00	0.00	0.00

DCP Crop Data											
Crop Name	Base Acres	CCC-505 CRP Reduction Acres	PLC Yield								
Corn	65.60	0.00	145								
Soybeans	44.80	0.00	46								

TOTAL 110.40 0.00

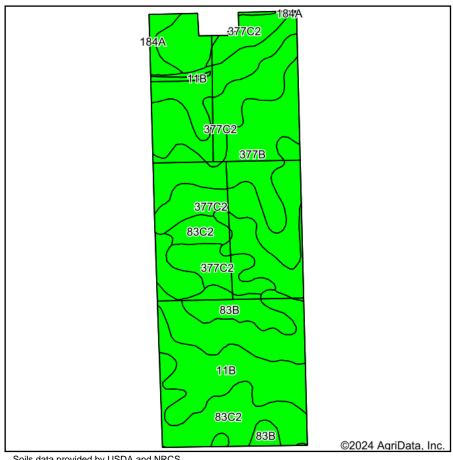
NOTES	

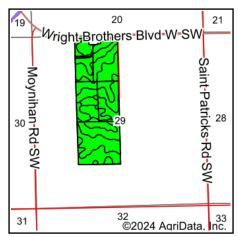
In accordance with Federal civil rights law and U.S. Department of Agriculture (USDA) civil rights regulations and policies, the USDA, its Agencies, offices, and employees, and institutions participating in or administering USDA programs are prohibited from discriminating based on race, color, national origin, religion, sex, gender identity (including gender expression), sexual orientation, disability, age, marital status, family/parental status, income derived from a public assistance program, political beliefs, or reprisal or retaliation for prior civil rights activity, in any program or activity conducted or funded by USDA (not all bases apply to all programs). Remedies and complaint filing deadlines vary by program or incident.

Persons with disabilities who require alternative means of communication for program information (e.g., Braille, large print, audiotape, American Sign Language, etc.) should contact the responsible Agency or USDA's TARGET Center at (202) 720-2600 (voice and TTY) or contact USDA through the Federal Relay Service at (800) 877-8339. Additionally, program information may be made available in languages other than English.

To file a program discrimination complaint, complete the USDA Program Discrimination Complaint Form, AD-3027, found online at <a href="http://www.ascr.usda.gov/complaint-filing-cust.html">http://www.ascr.usda.gov/complaint-filing-cust.html</a> and at any USDA office or write a letter addressed to USDA and provide in the letter all of the information requested in the form. To request a copy of the complaint form, call (866) 632-9992. Submit your completed form or letter to USDA by: (1) mail: U.S. Department of Agriculture Office of the Assistant Secretary for Civil Rights 1400 Independence Avenue, SW Washington, D.C. 20250-9410; (2) fax: (202) 690-7442; or (3) e-mail: program.intake@usda.gov. USDA is an equal opportunity provider, employer, and lender.

## **Soils Map**





State: Iowa County: Linn

Location: 29-82N-8W Township: Fairfax Acres: 116.55 Date: 6/19/2024







Soils data provided by USDA and NRCS.

Area Sy	/mbol: IA113, S	Soil Area	Version:	30										
Code	Soil Description	Acres	Percent of field	CSR2 Legend	Non-Irr Class *c	CSR2**	CSR	Bromegrass alfalfa AUM	Bromegrass alfalfa hay Tons	Corn Bu	Kentucky bluegrass AUM	Oats Bu	Smooth bromegrass AUM	Soybeans Bu
377C2	Dinsdale silty clay loam, 5 to 9 percent slopes, eroded	32.30	27.8%		Ille	85	73							
11B	Colo-Ely complex, 0 to 5 percent slopes	27.51	23.6%		llw	86								
83C2	Kenyon loam, 5 to 9 percent slopes, eroded	24.05	20.6%		Ille	84	70	10.6	6.3	212	3.7	88	6.2	61
377B	Dinsdale silty clay loam, 2 to 5 percent slopes	24.01	20.6%		lle	94	90							
83B	Kenyon loam, 2 to 5 percent slopes	6.78	5.8%		lle	90	87							



		•												
Code	Soil Description	Acres	Percent of field	CSR2 Legend	Non-Irr Class *c	CSR2**		Bromegrass alfalfa AUM	Bromegrass alfalfa hay Tons		Kentucky bluegrass AUM	Oats Bu	Smooth bromegrass AUM	Soybeans Bu
184A	Klinger silty clay loam, 1 to 4 percent slopes	1.90	1.6%		lw	95	95							
	Weighted Average			2.47	87.3	*-	2.2	1.3	43.7	0.8	18.2	1.3	12.6	

<sup>\*\*</sup>IA has updated the CSR values for each county to CSR2.

\*- CSR weighted average cannot be calculated on the current soils data, use prior data version for csr values.

\*c: Using Capabilities Class Dominant Condition Aggregation Method